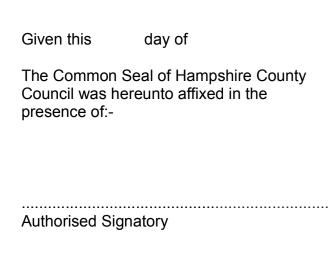
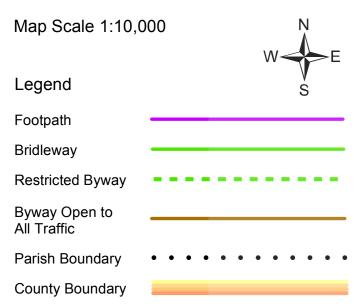
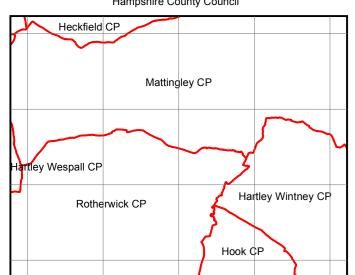


## THE HAMPSHIRE COUNTY COUNCIL (s.57(3) WILDLIFE AND COUNTRYSIDE ACT 1981) DEFINITIVE MAP OF PUBLIC RIGHTS OF WAY 2008





Public Rights of Way are not shown over any areas shaded in grey on the map below, as these are outside the administrative boundary of Hampshire County Council



Index to adjoining maps

17.24	18.24	19.24	
17.23	18.23	19.23	
17.22	18.22	19.22	

Map Number

18.23

