

MINUTES OF THE PARISH COUNCIL MEETING

Tuesday 1st March 2022, Village Hall 7.30pm

Present: Parish Councillors Alan Tyler (Chairman), Simon Barker, Mark Gifford Hazel Metz, Alison Mosson. Clerk Susan Turner: Members of the public 5

1 WELCOME & APOLOGIES

Apologies County Councillor Juliet Henderson, PCSO Andy Jones

2 REPORTS TO MEETING

Report received from Cllr Henderson:

<u>20mph</u> 'The HCC Economy, Transport and Environment (ETE) select committee working group is examining a 20mph county wide speed limit for villages and residential areas. They will report back later this year. The chair of the working Group is Cllr Stephen Philpott. Should residents and supporters of 20mph like to contact him his email is Stephen.Philpott@hants.gov.uk'

AGREED Unanimously that the proposed 20mph areas and the policing of them will put extra pressure on the Police when they don't have sufficient resources.

3 PUBLIC SESSION

- Reference planning application <u>22/00220/HSE</u> Tamburello, Farleigh Road. 'Erection of open store with external staircase to study/gym at first floor.' A neighbouring resident presented a detailed critique and scaled drawing of the proposed development illustrating its comparative bulk and local impact. See also 7.1.ii.
- **MINUTES OF PREVIOUS MEETING** of 4th January; also extraordinary PC meeting of 3rd February; both agreed and signed by Chairman.
- **DECLARATIONS OF INTEREST** in items on the Agenda none

6 FINANCE

6.1 Payments since last meeting

26	Clerk Salary Jan 2022	£290.55
27	South Downs Nat Parks Auth (SAS) – NP Reg14 doc	£8,220.00
28	Personalised Print (21046) - Newsletter Feb 2022	£48.30
29	Personalised Print (20142) - Newsletter Jan 2022	£28.5
30	Community Heart Beat Trust – Defib pads	£55.20
31	Clerk Salary Feb 2022	£290.55

6.2 Accounts to date – APPENDIX I

6.3 | S106 funding

NOTED There remains unused S106 funding from the Broadview development (Cleresden Rise) for Open Space and Equiped play.

AGREED An application for the Open Space funding for pond and rewilding projects.

7 PLANNING

7.1 | Parish Planning Applications – Planning update at APPENDIX II

i. New applications for consideration

<u>22/00466/FUL</u> (Validated 21 Feb 2022) 11 Woods Lane. Development of 3no. detached dwellings with associated access and landscaping.

NOTED This is a well thought out and well presented scheme, thorough in detail. It proposes to be well screened, considers neighbours, and very few people will be affected by it. However new development will – unavoidably – add to the cumulative increase and impact of traffic congestion and hazard on Woods Lane. Woods Lane is unsuited in width and nature to current (and almost any) traffic levels. The Parish Council recognises that recent new development and associated urbanisation has continued to be approved regardless – this proposal is supported by a traffic consultant's report... continued overleaf

For signature (p1 of 4)

<u>22/00466/FUL</u> (continued)

AGREED

The Parish Council is opposed on the grounds of cumulative increase of traffic congestion and hazard to pedestrians on Woods Lane. It was noted that the STaNHD traffic report – including for Woods Lane – is in the public domain.

<u>22/00220/HSE</u> (Validated 03 Feb 2022) Tamburello, Farleigh Road. Erection of open store with external staircase to study/gym at first floor.

AGREED

'The Parish Council considers this an unsuitable proposal for this location. It will, by means of its bulk and location, block views of the surrounding countryside and have an overbearing effect on the character and appearance of the area – and of heritage assets including the Cliddesden Conservation Area, and the setting of Grade II listed dwellings.'

ii. Appeal decision APP/H1705/W/21/3279572 (Dismissed 8th Feb 2022); 20/03197/PIP (Refused 12th March (DC 10th March)). Land Adjacent 14 Hackwood Lane. Permission in Principle for erection of 2 no. dwellings.

NOTED

The two retrospective applications for change of use and domestic structure associated with this location are scheduled for Development Control meeting of 6th April.

7.2 Neighbourhood Plan

NOTED

REGULATION 14 CONSULTATION submitted to residents, businesses and statutory consultees. The consultation period is from 15th February to 30th March (6 weeks). Comments from the previous Issues & Options Consultation have been considered and incorporated into this Draft Plan. Seeking however a strong level of feedback, both to endorse the Plan and also seek out and identify any causes for concern – some comments are very useful. All issues raised will be considered – and addressed / incorporated or answered – so there is likely still to be several months' work. Once this is completed, the Plan will be ready for Referendum.

7.3 Local Plan Update Progress has been delayed – due to uncertainty over national policy and also to change of Leader. Following Cllr Rhatigan's resignation, Simon Bound is now Leader (confirmed at Full Council meeting of 28th February) with Cllr John Izett (Evingar and Cabinet Member for Finance and Property) as Deputy. See **APPENDIX III** for a list of all Cabinet members.

It was reported that Full Council have said that BDBC is looking for Basingstoke to be a market town rather than the 'Capital of the South' and will fight the allocated housing number as strongly as it can. Mentioning that Basingstoke over the years has built too many houses; and also has essential need for Open Countryside for recreational use. The present LPU schedule is to consider housing in June, with Reg 18 Consultation for publication in the Autumn. If Upper Swallick continues not to be included there is little STaNHD will do, work at the moment continues behind the scenes.

STaNhD banners to be to be assessed and rationalised – some to come down, the best to be refurbished, there are some new ones left for strategic sites around the Village. Not intending for the time being to have more made.

8 HIGHWAYS & VILLAGE MAINTENANCE

- **8.1 Pond and drainage update** The contractors were intending to finish the pond works having left approximately eight feet untouched around the edge **APPENDIX IV** citing concerns over puncturing the liner. They agreed to return with a standard digger to remove more but the water level will need to be lower so this might take some time. HCC contractors will then make good including rebuilding the bank.
- **8.2** Lengthsman visit of 15th February Tasks the Old School House hedge cut back to some extent where encroaching into the road, the LM considered it couldn't be taken back further because of cutting into the wood, plus they didn't have equipment to reach the full height. The bus shelter was swept out and some encroaching vegetation removed.

ACTION Clerk to write to the Old School House (owners at c/o Old School House) requesting they keep the hedge cut back to the road edge.

For	signature	(n2 of	4)	
ıuı	Siulialule	UDZ OI		/

8.3 | Village entrance signage

AGREED Amended signage scheme (new signage only, not including 'gates) as circulated by HCC 'Safer Roads' – at a quoted cost of £2,320.20 – as follows:

Four new signs entering the Village – on left hand side at the 30mph signs on Farleigh Road (Southlea) and Woods Land (locations 1&2), on the right hand side on Hackwood Lane approaching the Village Hall (location 4); replacing the sign on Farleigh Road by Manor farm (location 3). (Also adding a 'pedestrians in road' warning sign between the Village Hall and Station Road (location 5)). **APPENDIX V**

AGREED | Approval of new Roe Deer logo as crafted by David Brown.

9 ROAD NAME SIGNS

NOTED Eleven road signs need replacing in the Village. Approval received from BDBC for the Parish Council to proceed as it wishes, so long as the Parish provides the funding and uses the BDBC approved contractors (Signways). The Parish Council can however submit its own design and logo to Signways.

10 BIODIVERSITY / CLIMATE / COMMUNITY

10.1 BDBC Biodiversity Improvement Zones (BIZ) Hatch Warren & Beggarwood 'Biodiversity Improvement Zone' (BIZ) was designated a pilot in 2020 – to improve biodiversity along verges and open spaces. Mark Ruffell has discussed extending this pilot to Cliddesden. A meeting is arranged with HBIC and BDBC Biodiversity officers.

10.2 Greening campaign

The Greening Campaign requires the support of the Parish Council to sign up to it – but is for the Community to lead on and engage with. Expert advice on rewilding, retrofit and community wellbeing is funded by Hampshire County Council.

AGREED to sign up to the Greening Campaign and present to the Parish Assembly.

10.3 | Jubilee Copse – Queen's green Canopy

The Farleigh Wallop Estate has designated a corner of the field close to the M3 **APPENDIX VI** to plant 576 trees (one for each Cliddesden resident). A mixture of native saplings including Oak and Beech have been planted by local volunteers, Lord Lymington and his estate manager.

AGREED | The Parish Council supports the tree planting and the Jubilee Copse.

Lord Lymington has also proposed a permissive footpath – leading from Woods Lane via the Jubilee Copse – and potentially to Southlea.

10.4 Village Hall Energy Efficiency HCC Parish & Town Council and Community grant Email of 14th February from the Village Hall Committee:

'The Hall is currently looking at a number of initiatives relating to improving the energy efficiency and reducing its carbon footprint and is applying for a HCC P&TC Grant to cover some or all of the costs. The key initiatives are:

- Solar Panels with Battery Store to reduce energy draw from the grid
- Replacement doors to reduce significant drafts.

'As the Hall is owned by the Parish Council, HCC are asking for a letter of support from the Parish Council, and permission for any works, to go alongside our grant application. Also, as owners, HCC would like clarification from the Parish Council that they are not contributing financially and the reasons for this.'

AGREED Letter to be supplied by Clerk to included that:

'In its capacity as Custodian Trustee for the Village Hall Committee (an unincorporated association) the Parish Council agreed unanimously in support of the application process and associated works.

'The Custodian does not manage the Trust property. The Village Hall Committee operates as a self-funding entity and looks to fund capital projects via grants and funds ring-fenced for these projects. The Parish Council does not have a budget for Village Hall expenditure and holds no unallocated reserves. As such the Parish Council does not have a role in funding this project.'

For signature (p3 of 4)	
-------------------------	--

10.5 | Community Resilience

PROPOSAL – To consider purchasing a generator for the Village Hall. Given the recent experience of the storms (Eunice then Franklin) and several days of power cuts, a generator for the Village Hall would provide a 'community power hub' – hot food, warm building, lighting, opportunity to charge phones and laptops.

Discussion

- SSE will provide and deliver to anyone of pension age a small generator to home if the power off more than 24 hours but only sufficient to boil a kettle.
- A Village Hall generator would need to be large enough to run kitchen, heating, lighting etc. New wiring needed to switch the power supply separate circuitry as for solar panels to a point where generator can plug in outside the building.
- Will be a large outlay, requires frequent maintenance, maybe hardly ever used.
- Could a feasible option be having the wiring put in place, then hiring a generator when needed? More info needed on various costs.
- During the storms, the Village Hall continued with power and classes continued, the hall wasn't available then to the village.

AGREED The Parish Council will further consider, if the proposal has Community and Village Hall support. To seek views of the Village Hall Committee and Parish Assembly.

11. FURTHER REPORTS/UPDATES

11.1 | Local Policing – February report from PCSO Andy Jones APPENDIX VII

11.2 Neighbourhood Watch

Suspicious activity report of 26th February:

'At approximately 1pm today a silver Ford Transit was seen taking an old radiator from the back of a property on Southlea. The radiator had been left behind other items so the person must have had a time for a good look around.

'Please remain vigilant and report anything suspicious to the police, either via 101 or https://www.hampshire.police.uk/ro/report/ocr/af/how-to-report-a-crime/

11.3 | Hants Police and Crime Commissioner meeting

New date: Monday 25 April, 6pm, Cliddesden Village Hall.

11.4 Election Thursday 5th May – Mark Ruffell will not be standing again for election so we will be losing our local Ward Councillor.

Agreed if possible to hold a public meeting in Cliddesden to invite all candidates to explain their position on issues relating to this area – in particular what they feel about Upper Swallick and protection of countryside. Clerk to contact all candidates.

Ouestion raised whether there will be a leaving event for Cllr Ruffell.

11.5 Newsletter – Thanks to Christine Stanbury for joining the team of Editors.

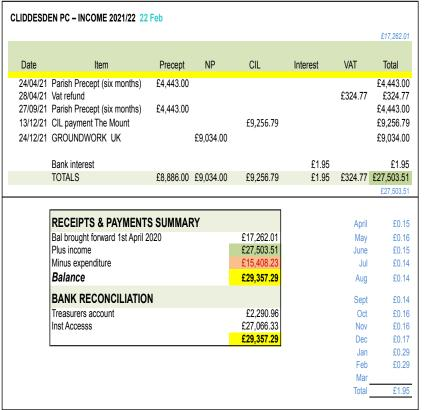
12. MEETINGS 2022

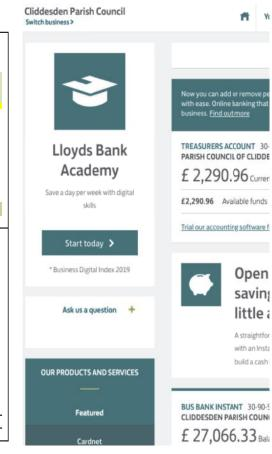
Tuesdays 7.30pm, Village Hall 3rd May (AGM), 5th July, 6th Sept, 1st Nov Parish Assembly Friday 6th May, 7 for 7.30pm

Meeting closed at 9.25pm with thanks to all present

For	signature	(p4 of	4)		Date	
-----	-----------	--------	----	--	------	--

APPENDIX I: ACCOUNTS AT 22 Feb 2022





Date		Supplier	Description	Means	Salary	Expenses	Finance/ Admin	N'letter	Maint/ce	Community	Returned funds	NP	VAT	TOTAL
08/04/21	1	HALC (NALC)	Subcription	BACs			£266.27							£266.2
20/04/21	2	Clerk	SalaryApr 2021	BACs	290.55		2200.27							£290.5
03/05/21	3	Personalised Print	20039-Mar(+insert)/April	BACs	200.00			£64.13						£64.1
05/05/21	4	Personalised Print	21007-May	BACs				£29.88						£29.8
13/05/21	5	Royal Mail Group	Freepost Licence Fee	BACs								£99.50	£19.90	£119.4
15/05/21	6a	MG for Wickes	Hammarite paint	BACs					£25.00				£5.00	£30.0
15/05/21	6b	MG for Screwfix	Paint brushes	BACs					£5.65				£1.12	£6.7
15/05/21	7	Groundforce	Returned Locality Grant	BACs							£2,504.50			£2,504.5
20/05/21	8	Clerk	SalaryMay 2021	BACs	290.55									£290.5
20/05/21	9	Candovers PC	PC Reid donation	BACs						£50.00				£50.0
28/05/21	10	BHIB	Insurance	BACs			£359.87							£359.8
27/06/21	11	Personalised Print	21104-June	BACs				£31.98						£31.9
27/06/21	12	Clerk for LandReg	Deeds-CartCottage	BACs			£6.00							£6.0
01/07/21	13	Personalised Print	21020-July	BACs				£31.98						£31.9
01/07/21	14	Clerk	SalaryJune 2021	BACs	290.55									£290.5
31/08/21	15	Clerk	SalaryJuly 2021	BACs	290.55									£290.
31/08/21	16	Clerk	SalaryAug 2021	BACs	290.55									£290.5
21/08/21	17	CPRE	Subscriiption 2021/22	DD						£36.00				£36.0
02/10/21	18	Clerk	SalarySept 2021	BACs	290.55									£290.
02/11/21	19	Clerk	SalaryOct 2021	BACs	290.55									£290.
02/11/21	20a	Personalised Print	21022-Aug + extra copies	BACs				£33.66						£33.
02/11/21	20b	Personalised Print	21025-Sept	BACs				£31.98						£31.9
02/11/21	20c	Personalised Print	21030-Oct	BACs				£31.98						£31.
26/11/21	21	Clerk	SalaryNov 2021	BACs	290.55									£290.
06/12/21	22	ST for Land Reg	Deeds Hoopers Mead	BACs			£6.00							£6.0
07/12/21	23	DB for Wix	Website Upgrade	BACs								£102.60	£20.52	£123.1
15/12/21	24a	Personalised Print	21033-Nov	BACs				£28.53						£28.
15/12/21	24b	Personalised Print	21040-Dec	BACs				£68.10						£68.
29/12/21	25	Clerk	SalaryDec 2021	BACs	290.55									£290.5
21/01/22	26	Clerk	SalaryJan 2022	BACs	290.55								_	£290.
04/02/22	27	SDNPA	SAS-NP-Reg14 doc	BACs								£6,850.00	£1,370.00	£8,220.
04/02/22	28	Personalised Print	21046-Feb	BACs				£48.30						£48.3
22/02/22	29	Personalised Print	20142-Jan	BACs				£28.53						£28.
22/02/22	30	CommunityHB-trust	Defib pads (adult)	BACs						£46.00			£9.20	£55.
22/02/22	31	Clerk	SalaryFeb 2022	BACs	290.55									£290.5
		TOTALS			3196.05	0	638.14 Finance/	429.05	30.65	132	2504.5	7052.1	1425.74	15408.
Date		Supplier	Description	Means	Salary	Expenses	Admin	N'letter	Maint/ce	Cit.	Returned funds	NP	VAT	TOTAL

APPENDIX II PARISH PLANNING UPDATE - 24 Feb 2022

- <u>22/00466/FUL</u> (Validated 21 Feb 2022) 11 Woods Lane. Development of 3no. detached dwellings with associated access and landscaping. Consultation to 15th March
- <u>22/00220/HSE</u> (Validated 03 Feb 2022) Tamburello, Farleigh Road. Erection of open store with external staircase to study/gym at first floor. Consultation to 7th March
- <u>21/03678/RET</u> (Granted 9th February) 5 Langdale Rise. Retention of open-sided, flat roofed, timber gazebo in rear garden (retrospective).
- <u>21/03638/RET</u> (Pending DC 6th of April) Faerie Meadows 14 Hackwood Lane. Retention of a domestic outbuilding (retrospective).
- 21/03454/HSE (Withdrawn 26th Jan) 27 Southlea. Erection of New Garage and gates
- <u>T/00568/21/TPO</u> (Approved 26th Jan) Church Farm House. T4 Horse Chestnut: prune. T6 Lime: crown clean T7 Lime.
- <u>21/02799/FUL</u> (Granted 22nd March, Validated 26 Aug 2021) Myhaven, Woods Lane. Conversion and alteration of existing redundant barn to a four bedroom dwelling.
- 21/02118/FUL (Pending 23 Jun 2021) Land Adjacent To Millars Cottages, Station Road. Erection of a single detached one and a half storey dwelling.
- <u>21/02056/FUL</u> (Pending 17 Jun 2021) 7 Woods Lane. Erection of a two bedroom bungalow with associated car parking.
- <u>21/01646/HSE</u> (Pending 12 May 2021) Swallick Cottage, Alton Road. Erection of part single storey, part two story rear extension, new front porch, bay window and detached garage with living accommodation above.
- 21/01321/RET (Pending DC of 6th April) Faerie Meadow, 14 Hackwood Lane. Change of use to residential garden land.
- Appeal ref APP/H1705/W/21/3279572 (Dismissed 8th Feb 2022); 20/03197/PIP (Refused 12th March (DC 10th March)). Land Adjacent 14 Hackwood Lane. Permission in Principle for erection of 2 no. dwellings.

Old Basing Applications (MSA J6)

- <u>20/03130/FUL</u> (Pending, Validated 04 Dec 2020) Land At M3 Junction 6 From Junction 5 Off Slip Basingstoke. Construction of temporary access road to enable construction of Basingstoke Motorway Service Area (Land At M3 Junction 6 From Junction 5 Off Slip).
- 17/03487/FUL (Pending, Validated 02 Nov 2017) Land Adjacent To Junction 6 M3 Basingstoke. Construction of a new Motorway Service Area to comprise an amenity building, lodge, drive thru coffee unit, associated car, coach, motorcycle, caravan, HGV and abnormal load parking, and a fuel filling station with retail shop, together with alterations to the adjoining roundabout on the M3 and slip roads to form an access point and works to the highway. Provision of landscaping, infrastructure and ancillary works.

APPENDIX III BDBC CABINET AS FROM 28 Feb 2022

Cllr Simon Bound – Leader Cabinet chair and Portfolio includes... • corporate communications • corporate strategy • economic development • economic recovery • emergency planning • inward investment • strategic partnerships

Cllr John Izett – Deputy Leader Cabinet Member for Finance and Property

Cllr Rebecca Bean – Cabinet Member for Health, Wellbeing and Leisure

Cllr Hayley Eachus – Cabinet Member for Recycling, Waste and Regulatory Services

Cllr Tristan Robinson – Cabinet Member for Homes and Economy

Cllr Mark Ruffell - Cabinet Member for Natural Environment and Climate

New Councillors to join Cabinet:

Cllr Jay Ganesh Cabinet Member for Planning and Infrastructure

Cllr Jenny Vaux Cabinet Member for Community Development.

APPENDIX IV POND CLEARING UPDATE – c8 feet left around the edges - HCC to complete





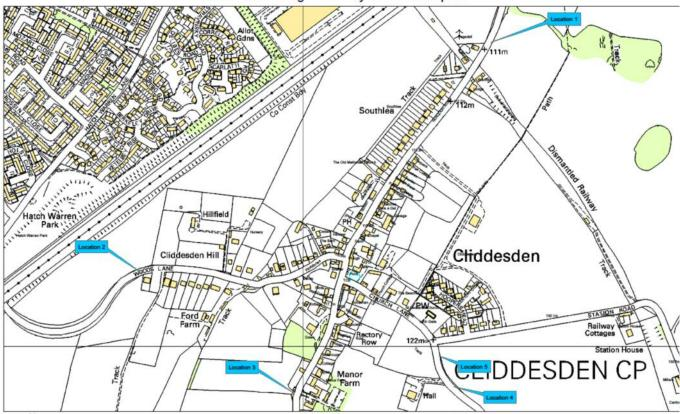






APPENDIX V NEW GATEWAY SIGNAGE LOCATIONS





1) Price breakdown (one sign only on Farleigh Road)-

Location 1								
Traffic management (>50mph)	S0102150	Erect and dismantle traffic safety measures to Chapter 8 Plan SC7 for single carriageway 50mph or more. Base length 100 metres.	no.	£154.64	£154.64	1		£154.6
Removal of existing signs	S0201260	Take up or down and dispose off site traffic sign not exceeding 2 square metres in area.	no.	£7.53	£7.53	3		£22.5
		Take up or down and dispose off site post not exceeding 100mm in						
Removal of existing posts	S0201310		no.	£11.30	£11.30	2		£22.6
		Permanent retroreflective traffic sign as non lit sign unit exceeding 1 square						
Mount new name sign	\$1250070	metre but not exceeding 2 square metres in area.	no.	£136.12	£136.12	1		£136.1
								£335.9
Location 2								
		Erect and dismantle traffic safety measures to Chapter 8 Plan SC7 for single						
Traffic management (>50mph)	S0102150	carriageway 50mph or more. Base length 100 metres.	no.	£154.64	£154.64	1		£154.6
Removal of existing sign	S0201260	Take up or down and dispose off site traffic sign not exceeding 2 square metres in area.	no.	£7.53	£7.53	2		£15.0
		Permanent retroreflective traffic sign as non lit sign unit exceeding 1 square						
Mount new name sign	S1250070	metre but not exceeding 2 square metres in area.	no.	£136.12	£136.12	1		£136.1
								£305.8
Location 3								2000.0
Traffic management (30mph)	S0102080	Erect and dismantle traffic safety measures to Chapter 8 Plan SC4 for single carriageway 30mph or less. Base length 80 metres.	no	£73.66	£73.66	1		£73.66
Removal of existing signs	S0201260	Take up or down and dispose off site traffic sign not exceeding 2 square metres in area.	no.	£7.53	£7.53	1		£7.5
		Take up or down and remove to store traffic sign not exceeding 2 square			£8.21			£16.42
Remove hydrant sign	S0200170	metre in area.	no.	£8.21		2		
		Take up or down and dispose off site post not exceeding 100mm in			£11.30			£22.60
Removal of existing posts	S0201310		no.	£11.30		2		
Install new 76mm post, 1m above ground level	\$1260010	Tubular steel post 76mm diameter not exceeding 2 metres in length.	no.	£55.91	£55.91	1		£55.9
Install new 76mm post, 2m above ground level	S1260020	tubular steel post 76mm diameter exceeding 2 metres but not exceeding 3 metres in length.	no.	£70.79	£70.79	1		£70.7
Mount new name sign	\$1250070	Permanent retroreflective traffic sign as non lit sign unit exceeding 1 square metre but not exceeding 2 square metres in area.	no.	£136.12	£136.12	1		£136.1
Refit hydrant sign		Remove from store and re-erect traffic sign non lit not exceeding 0.5 square metres in area on posts or supports.	no.	£13.54	£13.54	1		£13.54
Neit Hydrant sign	31200010	metes in area on posts of supports.	110.	£10.04		'		
								£396.5
Location 4								
		Erect and dismantle traffic safety measures to Chapter 8 Plan SC7 for single						
Traffic management (>50mph)	50102150	carriageway 50mph or more. Base length 100 metres.	no.	£154.64	£154.64	1		£154.6
December of the formation	00004000	Take up or down and dispose off site traffic sign not exceeding 2 square		07.50	07.50			07.5
Removal of existing sign	50201260	metres in area. Permanent retroreflective traffic sign as non lit sign unit exceeding 1 square	no.	£7.53	£7.53	1		£7.5
Mount new name sign	\$1250070	metre but not exceeding 2 square metres in area.	no.	£136.12	£136.12	1		£136.1
Would new harne sign	31230070	Remove from store and re-erect traffic sign non lit not exceeding 0.5 square	HO.	£130.12	£130.12	- '		£ 130.1
Refit school sign to new post	S1266010	metres in area on posts or supports.	no.	£13.54	£13.54	1		£13.5
								£311.8
						8	ubtotal:	£1,350.1
						20% cont	ingency	£270.03
							Total	£1,620.20
					Profes	sional Fees	charges:	£700.00
						Gra	nd total:	£2,320.20



APPENDIX VII - POLICE UPDATE FROM PCSO ANDY JONES of 16th February

Officers are investigating a number of reports of thefts from motor vehicles and have arrested a man.

Between Wednesday, 26 January and Wednesday 2 February, a number of vehicles were broken into in areas between Burghclere and Beacon Hill. Various items including number plates, Apple Airpods, handbags and clothing were stolen.

On Saturday, 5 February, officers arrested a 47-year-old man from Havant on suspicion of the following offences:

- Theft from a motor vehicle in Whitchurch between Wednesday 26, January and Wednesday, 2 February
- Theft from a motor vehicle in Micheldever, Wed 26 January
- Theft from a motor vehicle in East Stratton, Thur 27 January
- Theft from a motor vehicle in Dummer on Friday 28 January
- Three x theft from a motor vehicle at Beacon Hill on Saturday, 29 January

Many other theft from vehicles that have occurred in the Upon Grey & Candovers Area – not to mention two other counties – are also being linked to the individual in question. As of the 15th February it was around 26 offences (but still potentially increasing) which are to be put before the suspect. He has been questioned by officers and released under investigation while enquiries continue.

Information that we receive from the community is vital and informs where we put our resources and take action against any illegal activity.

We would like to take this opportunity to remind motorists to make sure you remove valuables from your vehicle and lock it. Make sure to physically check that doors and window are locked, especially if you have used the remote to lock the vehicle, then look inside again to make sure you've not left anything.

Further information and advice on how to keep your vehicle secure can be found on our website: https://www.hampshire.police.uk/cp/crime-prevention/theft-from-avehicle/vehicle-safe-and-sound/