#### **Location 1a – Alkham Valley Road jw Wolverton Hill**



Existing speed limit signs to be taken down and set aside (TD1/1 & TD1/2). Post to be tipped. New and existing signs to be installed on new post (1/1, 1/2 & 1/3) in place of the existing within southern grass verge. Please refer to sign schedule and attached sign designs.

New sign (1/1) to face traffic travelling in north-east direction along Alkham Valley Road, signage to refer to Wolverton Hill.

Street view

looking north-east

# **Location Details:**

Road Name and Postcode: Alkham Valley Road, Alkham, CT15 7DS

USRN: 11300033

Grid Reference: (626574,142811)

#### **Location 1b - Alkham Valley Road jw Wolverton Hill**



New sign to be installed on new post (2/1) within southern grass verge. Please refer to sign schedule and attached sign designs.

New sign (2/1) to face traffic travelling in south-west direction along Alkham Valley Road, signage to refer to Wolverton Hill.

Street view looking

north-west

# **Location Details:**

Road Name and Postcode: Alkham Valley Road, Alkham, CT15 7DS

USRN: 11300033

Grid Reference: (626574,142811)

#### Location 2 - Alkham Valley Road jw Hogbrook Hill Lane

Rich Alla Kaille



New signs to be installed on new post (3/1 & 3/2) behind existing name plate and bush, in south-western grass verge. Signs to be mounted so they are clearly visible to traffic travelling along Alkham Valley Road. Please refer to sign schedule and attached sign designs.

New signs (3/1 & 3/2) to face traffic travelling along Alkham Valley Road, signage to refer to Hogbrook Hill Lane.

Street view looking

south-east

#### **Location Details:**

Road Name and Postcode: Hogbrook Hill Lane, Alkham, CT15 7QH

USRN: 11300627

Grid Reference: (625643,142314)

#### Location 3a – Alkham Valley Road jw Meggett Lane



New sign to be installed on new post (4/1) in northern grass verge. Please refer to sign schedule and attached sign designs.

New sign (4/1) to face traffic travelling east along Alkham Valley Road, signage to refer to Meggett Lane.

Street view looking

north-east

# **Location Details:**

Road Name and Postcode: Alkham Valley Road, Alkham, CT15 7EW

USRN: 11300033

Grid Reference: (624837,141755)

#### <u>Location 3b – Alkham Valley Road jw Meggett Lane</u>



**Location Details:** 

Road Name and Postcode: Alkham Valley Road, Alkham, CT15 7EW

USRN: 11300033

Grid Reference: (624904,141788)

New sign to be installed on new post (5/1) in southern grass verge. Please refer to sign schedule and attached sign designs.

New sign (5/1) to face traffic travelling west along Alkham Valley Road, signage to refer to Meggett Lane.



#### <u>Location 3c – Meggett Lane jw Alkham Valley Road</u>




**Location Details:** 

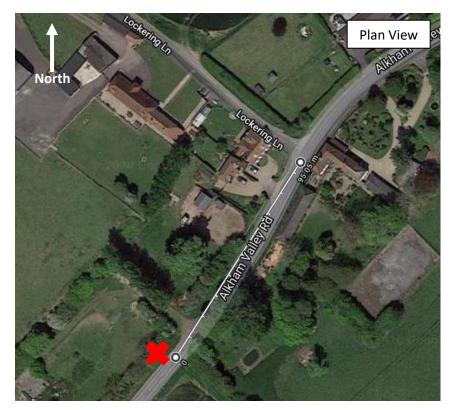
Road Name and Postcode: Meggett Lane, Alkham, CT15 7EW

USRN: 11300798

Grid Reference: (624895,141781)



#### <u>Location 4a – Alkham Valley Road jw Lockering Lane</u>



Existing sign to be taken down and set aside (TD4/1). Existing signs (TD4/2 & TD 4/2) and post to be taken down and tipped. New and existing sign to be installed on new posts (6/1 & 6/2) in northern grass verge where existing signage is located. Please refer to sign schedule and attached sign designs.

Signs (6/1 & 6/2) to face traffic travelling north-east along Alkham Valley Road, signage to refer to Lockering Lane.

#### **Location Details:**

Road Name and Postcode: Alkham Valley Road, Drellingore CT18 7ES

USRN: 11303098

Grid Reference: (624662,141549)



#### **Location 4b - Alkham Valley Road jw Lockering Lane**



New sign to be installed on new post (7/1) in northern grass verge. Please refer to sign schedule and attached sign designs.

New sign (7/1) to face traffic travelling south-west along Alkham Valley Road, signage to refer to Lockering Lane.

# **Location Details:**

Road Name and Postcode: Alkham Valley Road, Alkham, CT15 7EL

USRN: 11300033

Grid Reference: (624763,141690)



#### **Location 5a**



New sign to be installed on new post (8/1) in eastern grass verge. Please refer to sign schedule and attached sign designs.

New sign (8/1) to face traffic travelling north along Stombers Lane, signage to refer to Stombers Lane.

# **Location Details:**

Road Name and Postcode: Stombers Lane, Drellingore, CT18 7ER

USRN: 11303100

Grid Reference: (624114,141113)



#### **Location 5a**



New sign to be installed on new post (9/1) in southern grass verge. Please refer to sign schedule and attached sign designs.

New sign (9/1) to face traffic travelling west along Stombers Lane, signage to refer to Stombers Lane.

#### **Location Details:**

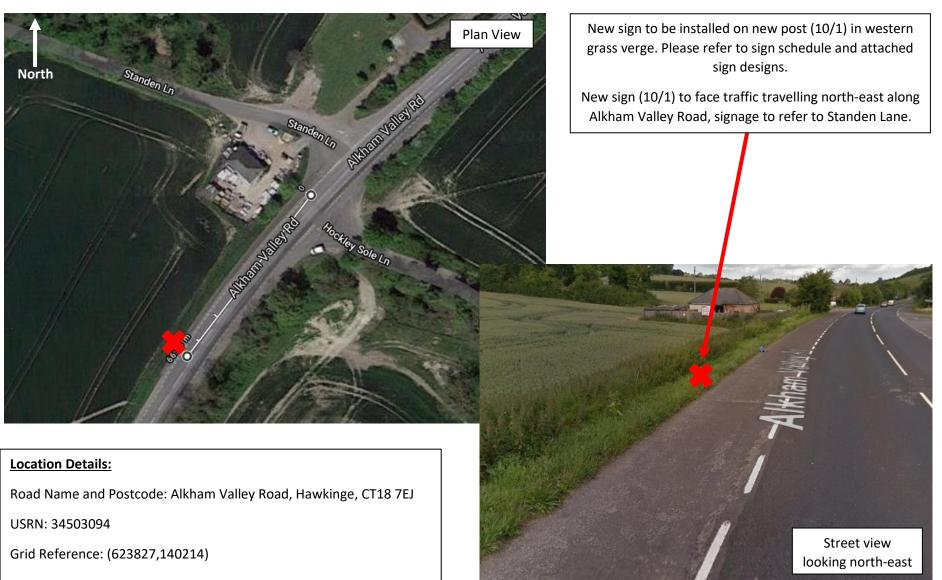
Road Name and Postcode: Stombers Lane, Drellingore, CT18 7ER

USRN: 11303100

Grid Reference: (624122,141143)



#### <u>Location 6a – Alkham Valley Road jw Standen Lane</u>



#### <u>Location 6b – Alkham Valley Road jw Standen Lane</u>



**Location Details:** 

Road Name and Postcode: Alkham Valley Road, Lower Standen, CT18 7EJ

USRN: 11303099

Grid Reference: (623923,140307)

New sign to be installed on new post (11/1) in southeastern grass verge. Please refer to sign schedule and attached sign designs.

New sign (11/1) to face traffic travelling south-west along Alkham Valley Road, signage to refer to Standen Lane.



#### Location 6c - Hockley Sole Lane jw Alkham Valley Road



New sign to be installed on new post (12/1) in northern grass verge. Please refer to sign schedule and attached sign designs.

New sign (12/1) to face traffic turning west into Hockley Sole Lane from Alkham Valley Road, signage to refer to Hockley Sole Lane.

#### **Location Details:**

Road Name and Postcode: Hockley Sole Lane, Capel-le-Ferne,

CT18 7ET

USRN: 11300626

Grid Reference: (623892,140257)

