



RESULTS OF QUESTIONNAIRE ON THE USE OF THE DOWNS LINK THROUGH BRAMLEY





January 2018

SUMMARY OF SURVEY INTO THE USE OF THE DOWNS LINK THROUGH BRAMLEY

- Survey conducted using Survey Monkey (on-line) and by paper questionnaires distributed by post to 1398 addresses in the Parish.
- Issued in early December 2017. Returns requested by January 8th 2018. Late responses included.
- 456 responses received by deadline. Majority were paper copies.
- Instructions did not restrict responses to one per household because of difficulty in policing:
 - Analysis has broken down number of responses by street both as a function of number of households and as a function of number of registered voters. These are shown as the last two graphs of this summary.
- This summary is restricted to presentation of the results. No attempt is made to interpret the outcomes.

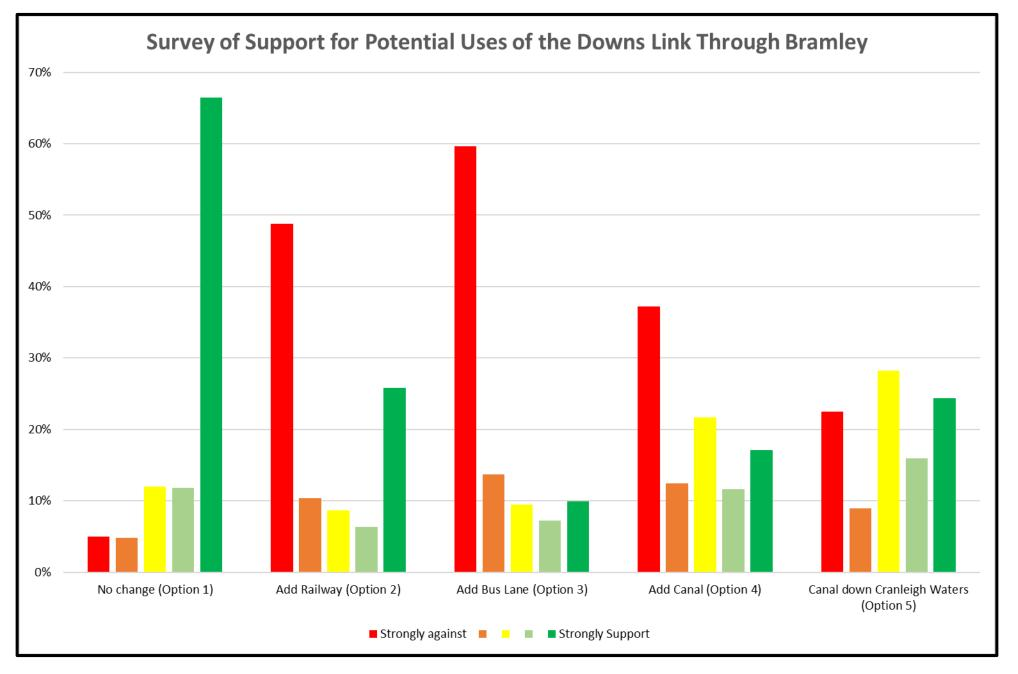
Questions 1 to 5 asked the respondent to indicate their strength of feeling for or against each of the following 5 options:

- 1. Maintain current situation pedestrian, cycle and equestrian right of way only.
- 2. Restore a railway connecting Cranleigh to Guildford retain pedestrian and cycle right of way.
- 3. Install a guided bus lane connecting Cranleigh to Guildford retain pedestrian and cycle right of way.
- 4. Construct the Wey and Arun canal along Downs Link through Bramley (Gosden Aqueduct to just south of Linersh Wood Close) retain pedestrian, cycle and equestrian right of way.

Although not using the Downs Link, the following option is part of the discussion:

5. Construct the Wey and Arun canal using the route of Cranleigh Waters.

The results are shown in the following graph.

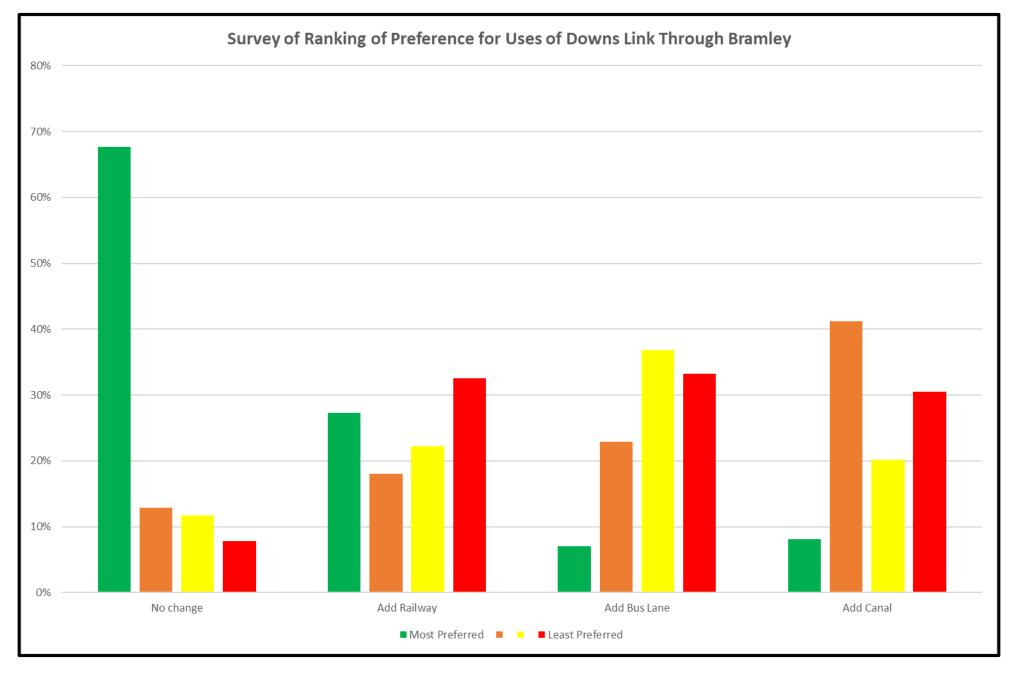


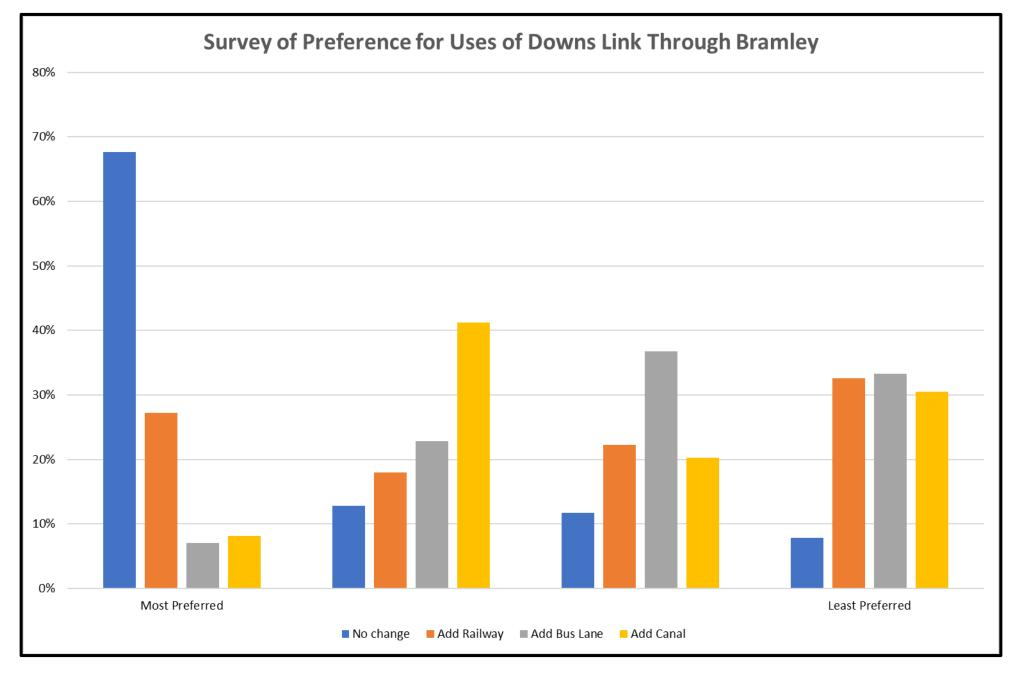
Question 6 asked the respondent to rank options 1-4 in terms of their preference for future use of the Downs Link.

- 1. Maintain current situation pedestrian, cycle and equestrian right of way only.
- 2. Restore a railway connecting Cranleigh to Guildford retain pedestrian and cycle right of way.
- 3. Install a guided bus lane connecting Cranleigh to Guildford retain pedestrian and cycle right of way.
- 4. Construct the Wey and Arun canal along Downs Link through Bramley (Gosden Aqueduct to just south of Linersh Wood Close) retain pedestrian, cycle and equestrian right of way.

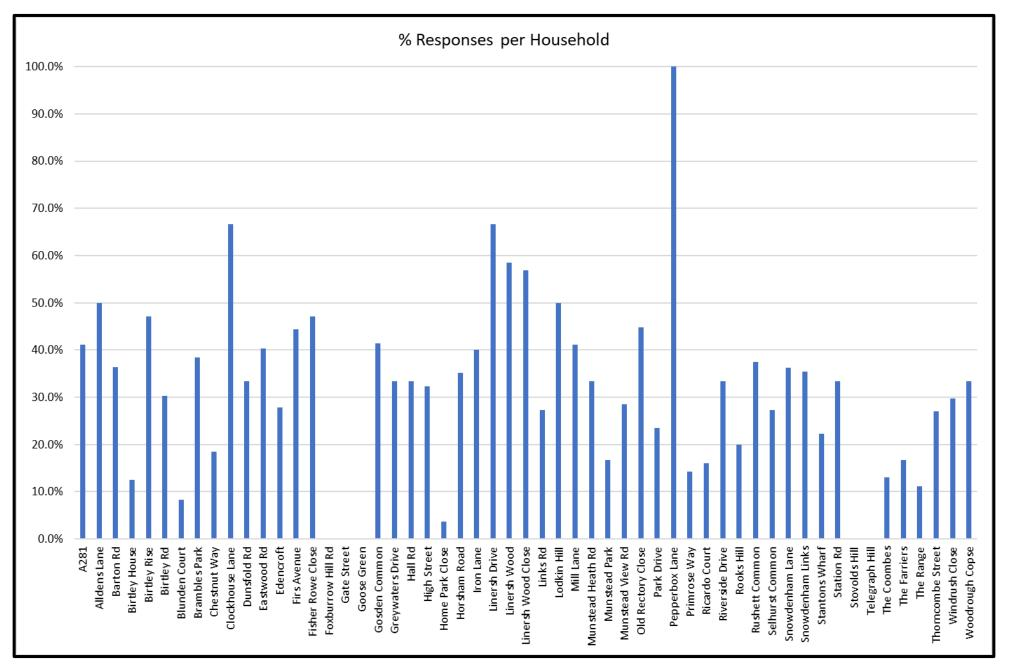
The results are shown in the following two graphs.

- The first graph shows level of preference for each option.
- The second graph shows the relative options by strength of preference.





Downs Link Use Questionnaire 2017-18



Downs Link Use Questionnaire 2017-18

