Sturton by Stow and Stow Neighbourhood Plan 2019 - 2036

Neighbourhood Profile

Appendix 2: Supplementary Photographs and Views





Contents

Character Area 1 (Sturton by Stow Pre-1945)	4
High Street	
Marton Road	g
Saxilby Road	11
Tillbridge Lane	12
Village Core Area	14
Character Area 2 (Sturton by Stow Post -1945)	
Ashfield	
Beeches	20
The Close	21
High Street	24
Larners' Fields	
Manor Farm	27
Marton Road	
Old Rectory	29
Rectory Gardens	31
Stretton Close	36
Character Area 3 (Stow Village)	37
Important Views of Character Area 3	37
Supplementary Photographs of Character Area 3	45

Character Area 4 (Rural Stow)	61
Supplementary Photographs of Character Area 4	64
Character Area 5 (Rural Sturton by Stow and Stow Park)	93
Supplementary Photographs of Character Area 5	93

Character Area 1 (Sturton by Stow Pre-1945)

High Street

- 1. Street scene from junction with Marton Road
- 2. 19C terrace including Tillbridge Tastery
- 3. St Hugh's Church Grade II listed
- 4. Early 18C detached house
- 5. 18C Manor house
- 6. The old shoemaker shop
- 7. The old Quaker meeting house Grade II listed
- 8. 1911 detached house with mid-point cogging
- 9. The old post office
- 10. 18C barn
- 11. Entrance to Bradshaw's depot
- 12. Stow Road street scene
- 13. Open countryside to the West of the village
- 14. Green space with seating
- 15. Green space pasture field

Marton Road

- 1. 18C row of former shops inc blacksmith
- 2. Former business premises. 18C house with extension
- 3. Street scene showing mature trees
- 4. 19C farmhouse
- 5. 19C farmhouses
- 6. 1939 red brick semi-detached house
- 7. Non-designated heritage asset ridge and furrow field North
- 8. Non-designated heritage asset ridge and furrow field South

Saxilby Road

- 1. Street scene Saxilby Road
- 2. Former blacksmith with old Red Lion pub sign frame
- 3. Newly constructed house with period characteristics

Tillbridge Road

- 1. Tillbridge road street scene
- 2. 18C terrace with Malthouse
- 3. 19C terrace
- 4. The old school
- 5. 19C barn
- 6. 19C former chapel

Village core area

- 1. Street scene core area
- 2. The village shop
- 3. The Plough pub
- 4. 18C semi-detached cottages
- 5. The village green
- 6. Example of garden wall coping pattern

High Street



1. Street scene from junction with Marton Road



3. St Hugh's Church - Grade II listed



2. 19C terrace including Tillbridge Tastery



4. Early 18C detached house



5. 18C Manor house



7. The old Quaker meeting house - Grade II listed



6. The old shoemaker shop



8. 1911 detached house with mid-point cogging



9. The old post office



11. Entrance to Bradshaw's depot



10. 18C barn



12. Stow Road street scene



13. Open countryside to the West of the village



14. Green space with seating



15. Green space pasture field

Marton Road



18C row of former shops inc blacksmith



Street scene showing mature trees



Former business premises. 18C house with extension



19C farmhouse



19C farmhouse



Non-designated heritage asset ridge and furrow field North



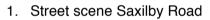
1939 red brick semi-detached house



Non-designated heritage asset ridge and furrow field South

Saxilby Road







2. Former blacksmith with old Red Lion pub sign frame



3. Newly constructed house with period characteristics

Tillbridge Lane



1. Tillbridge road street scene



3. 19C terrace



2. 18C terrace with Malthouse



4. The old school





5. 19C barn

6. 19C former chapel

Village Core Area



1. Street scene core area



3. The Plough pub



2. The village shop



4. 18C semi-detached cottages





5. The village green

6. Example of garden wall coping pattern

Character Area 2 (Sturton by Stow Post -1945)

Ashfield Beeches The Close Glebe High Street Larners' Fields Manor Farm Marton Road **Old Rectory** Rectory Gardens Stretton Close

Ashfield


























Beeches



The Close

























High Street





Larners' Fields











Manor Farm







Marton Road



Old Rectory













Rectory Gardens



































Stretton Close





Character Area 3 (Stow Village)

Important Views of Character Area 3

- IV1 Stow Minster and Thatched Cottage from Ingham Road end of footpath to St Mary's Crescent
- IV4.1 Stow Minster and Cross Keys pub from Stow Park Road
- IV4.2 Village Green from Stow Park Road, ie looking northwards.
- IV5.1 View east from corner of Stow Park Road by cemetery
- IV5.2 View to west from from south-west corner of Manor Farm homestead. Photo taken from just next to the car park for the rented properties
- IV5.3 View of landscape beyond cemetery gate
- IV5.4 View to west from bend opposite cemetery.jpg
- IV6.1 View to NE from just north of the bend where School Lane meets the B1241
- IV6.2 Pasture ie looking NW from the north end of School Lane
- IV6.3 Pasture by B1241 opposite 5 Church Lodge.jpg
- IV6.4 Stow Minster from Sturton Road, looking north.
- IV6.5 Stow Minster from the bend in B1241 round Church Lodge
- IV6.6 View from SE of Stow Minster and grave yard taken from B1241
- IV6.7 View to SW from 30mph sign on Sturton Road
- IV9.1 View north as footpath FC/3 (Ingham Road to Sturton) emerges from copse
- IV9.2 View east as footpath FC/3 (Ingham Road to Sturton) emerges from copse
- IV9.3 View south as footpath FC/3 (Ingham Road to Sturton) emerges from copse
- IV10 View of Stow from western branch of footpath FC/2 to Sturton from Stow Park Road



IV1 Stow Minster and Thatched Cottage



IV4.1 Stow Minster and Cross Keys pub from Stow Park Road



IV4.2 Village Green



IV5.1 View east from corner by cemetery



IV5.2 View to west from corner of Manor Farm



IV5.3 View of landscape beyond cemetery gate



IV5.4 View to west from bend opposite cemetery



IV6.1 View NE from junction of School Lane with B1241



IV6.3 Pasture by B1241 opposite Church Lodge

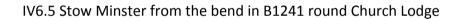


IV6.2 Pasture from north end of School Lane



IV6.4 Stow Minster from Sturton Road







IV6.6 View from SE of Stow Minster and grave yard taken from B1241



IV6.7 View SW from by 30MPH sign on Sturton Road







IV9.1, 9.2 and 9.3 Views south, east and north respectively as path emerges from copse onto field



IV10 View of Stow from western branch of footpath to Sturton from Stow Park Road

Supplementary Photographs of Character Area 3



1.1 St Mary's Crescent from South Drive



1.3 St Mary's crescent and start of footpath to Ingham Road



1.2 St Mary's Crescent looking east



1.4 Footpath from St Mary's Crescent to Ingham Road



1.5 Footpath to St Mary's Crescent from Ingham Road



2.1 School Lane from south end



1.6 Damaged verge on St Mary's Crescent



2.2 The Old School on School Lane



2.3 Rotting street sign on School Lane



3.2 Belle Vue Farm on Church Road



3.1 Church Road from south



3.3 Barn conversions on Church Road



3.4 Sewage pumping station on Church Road



4.2 Cross Keys pub from west door of Stow Minster



4.1 Stow Minster stands elevated above road



4.4 'Village Green' communal area



4.5 'Village Green' from west



4.7 Allotments by village green



4.6 Partially preserved barn opposite west door to Stow Minster



4.8 The Whipping Post on the village green



4.9 Blind corner by pub



5.1 Moat round Manor Farm



5.2 Play ground opposite pub



5.3 Stow Cemetery



5.4 Bench in cemetery



5.5 View past pub to Williams Garage



5.6 Stow Park Road no 1



5.8 View of Stow from corner by Cemetery



5.7 Cross Keys pub



6.1 View to west from corner B1241 and School Lane




6.2 Bend and invalid crossing made dangerous by hedge



6.4 Wide areas of green in centre of Stow, but ugly signage



6.3 SE corner of cross roads



6.5 Village sign and areas of green in centre of Stow



6.6 Listed 6 Sturton Road



7.1 Ingham Road from corner with South Drive



6.7 Listed Converted Wesleyan Chapel



7.2 Blocked ditch opposite telephone exchange on Ingham Road



7.5 Stow Minster from junction with South Drive



7.7 Thatched Cottage on Ingham Road



7.6 Ingham Road no 9



7.8 Redevelopment of Old Post Office





8.1 South Drive looking north



8.4 South Drive facing south from corner with St Mary's Crescent



8.3 South Drive verge damaged by lorries trying to pass parked cars



8.5 Bench on corner South Drive and Ingham Road



8.6 Untidy garden on South Drive



8.8 South Drive facing north



8.7 View of Stow Minster from South Drive



9.1 Footpath from Ingham Road by 30mph sign to Sturton



9.2 Footpath from Ingham Road passing through copse



9.3 Gate and bridge entering copse from north



9.4 Bridge at south end of fir tree copse



9.5 Clogged drain crossing footpath on north side of copse



10.1 Start of footpath from Stow Park Road south towards Sturton



10.2 Footpath south from Stow Park Road - junction of branches



10.3 View of Stow from western branch of footpath off Stow Park Road

Supplementary Photographs of Character Area 4

1.22 Cattle grazing by the Till

1. Ingham Road to Coates Public footpath from Squire's Bridge to Coates 1.23 View across the fields on leaving the village on Ingham 1.24 Towards the village from the River Till 1.1 1.25 Across the fields with the Cathedral in the distance Road 1.2 Approaching Stow from Ingham Road by Barley House 1.3 A 19th Century ex farmstead 2. Coates View south from Ingham Road with cathedral in the **Bungalows at Coates** 1.4 2.1 Coates Hall distance 22 2.3 Coates Hall Green Lane looking north from Ingham Road between 1.5 Copperfields, a 19th Century ex farmstead) and the flat tops Coates Hall from St Edith's 2.4 Green lane towards flat tops 2.5 Coates Hall A view of the flat tops from Green Lane 2.6 St Edith's 1.7 Green Lane towards Ingham Road 2.7 St Edith's looking towards farm buildings 1.8 Green Lane from Ingham Road St Edith's and moat to the foreground 2.8 1.9 Green Lane off Ingham Road 2.9 St Edith's as you approach 1.10 View from Green Lane The moat is part of the scheduled monument 1 11 2.10 1.12 Across the fields from Green Lane 2.11 Graveyard, St Edith's View from Green Lane across the fields The Maltby Family Monument 2.12 1.14 View from Green Lane towards Stow Groom's cottages, Coates 2.13 1.15 Wild flowers along Green Lane Farm cottages at Coates 1.16 Across the fields towards the Ridge Coates medieval village site and Grange Farm 2.15 Approach to Stow on Ingham Road as you approach Coates medieval village site 2.16 the village sign Coates Hall in the background 2.17 Squire's Bridge looking over the Till Across to Coates from Ingham Road 2.18 River Till looking northwards from Ingham Road Lane into Coates 2.19 1.20 River Till looking south 2.20 Across the fields from Coates River Till from Ingham Road 2.21 View from by St Edith's to Grange Farm 1.21

3.	Coates to Normanby and Normanby	3.23	Entering Normanby from the north	
3.1	Lane at Coates	3.24	Entering Normanby from Willingham on B1241	
3.2	Till drain looking north	3.25	Entering Normanby (East Farm on the left) from the	
3.3	Drain on Coates to Normanby back road	north	north on B1241	
3.4	Drain from Coates - Normanby lane	3.26	Leaving Normanby heading north on B1241	
3.5	Green Lane from the Till	3.27	View to Trent valley from Normanby	
3.6	Green Lane near Till	3.28	Looking to Stow Minster from Normanby	
3.7	By the bridge over the Till at the end of Green Lane	3.29	View from Normanby looking down to Stow Minster	
3.8	The Till at the end of Green Lane	3.30	Looking towards Normanby from lane	
3.9	The Till from the Coates to Normanby lane	3.31	Flat tops coming along the lane from Coates	
3.10	Lane from Coates to Normanby near the Till	3.32	North from Coates/Normanby lane	
3.11	The lane between Normanby and Coates looking in the	3.33	Stow Minster from the Coates/Normanby lane	
directi	ion of Coates	3.34	Stow Village from the north on the B1241	
3.12	Burnt out barn on lane near Normanby			
3.13	The flat tops, Normanby	4.	Northern end of Church Road	
			D 1 (O) D	
3.14	Flat-tops at Normanby from the north	4.1	Ponds west of Church Road	
3.14 3.15	Flat-tops at Normanby from the north East Farm from near the flat-tops	4.1 4.2	Area by ponds on west side of Church Road	
	•			
3.15	East Farm from near the flat-tops	4.2	Area by ponds on west side of Church Road	
3.15 3.16	East Farm from near the flat-tops East and West Farms from the flat-tops	4.2	Area by ponds on west side of Church Road	
3.15 3.16 3.17	East Farm from near the flat-tops East and West Farms from the flat-tops West Farm, Normanby	4.2	Area by ponds on west side of Church Road	
3.15 3.16 3.17 3.18	East Farm from near the flat-tops East and West Farms from the flat-tops West Farm, Normanby	4.2	Area by ponds on west side of Church Road	
3.15 3.16 3.17 3.18 Farm 3.19	East Farm from near the flat-tops East and West Farms from the flat-tops West Farm, Normanby 18th Century granary with lean-to 'cart' shed, West	4.2	Area by ponds on west side of Church Road	
3.15 3.16 3.17 3.18 Farm 3.19 for the	East Farm from near the flat-tops East and West Farms from the flat-tops West Farm, Normanby 18th Century granary with lean-to 'cart' shed, West Farm buildings including 'meal house' (grinding corn	4.2 4.3	Area by ponds on west side of Church Road Pond west of Church Road	
3.15 3.16 3.17 3.18 Farm 3.19 for the 3.20	East Farm from near the flat-tops East and West Farms from the flat-tops West Farm, Normanby 18th Century granary with lean-to 'cart' shed, West Farm buildings including 'meal house' (grinding corn cattle) to the west of West Farm	4.2 4.3	Area by ponds on west side of Church Road Pond west of Church Road Stow Park Road and north of Tillbridge Lane	
3.15 3.16 3.17 3.18 Farm 3.19 for the 3.20 the da	East Farm from near the flat-tops East and West Farms from the flat-tops West Farm, Normanby 18th Century granary with lean-to 'cart' shed, West Farm buildings including 'meal house' (grinding corn eattle) to the west of West Farm Lane and farm buildings (higher roofed building was	4.2 4.3 5. 5.1	Area by ponds on west side of Church Road Pond west of Church Road Stow Park Road and north of Tillbridge Lane Entrance to the cemetery. Stow Cemetery View from cemetery towards Stow Minster	
3.15 3.16 3.17 3.18 Farm 3.19 for the 3.20 the da 3.21	East Farm from near the flat-tops East and West Farms from the flat-tops West Farm, Normanby 18th Century granary with lean-to 'cart' shed, West Farm buildings including 'meal house' (grinding corn e cattle) to the west of West Farm Lane and farm buildings (higher roofed building was airy) to side of West Farm	4.2 4.3 5. 5.1 5.2	Area by ponds on west side of Church Road Pond west of Church Road Stow Park Road and north of Tillbridge Lane Entrance to the cemetery. Stow Cemetery	

5.6	Entering Stow from the west
5.7	Leaving Stow by the cemetery
5.8	View to Stow Minster from the bridleway off Stow Park
Road	
5.9	Looking south along bridleway towards Stow Park
Road	
5.10	Looking west from bridleway along farm track
5.11	Looking west to the power station from the bridleway
off Sto	ow Park Road
5.12	View from Stow Park Road across the fields
5.13	North from Stow Park Road
5.14	North from Stow Park Road (solar farm in the
backg	round)
5.15	Vistas to the south of Stow Park Road
5.16	Highfield Farm from the west
5.17	Electricity sub station, Stow Park Road
5.18	Gallows Dale, 18th Century farmhouse
6.	Thorpe Lane/Fleets Road/Fleets Lane
6.1	Fleets Lane
6.2	Fleets Lane 2
6.3	Fleets Lane 3
6.4	Parish Field
6.5	The Parish Field
6.6	View from Fleets Lane
6.7	Bench at corner of Fleets Lane and Thorpe Lane

- 6.8 The Cathedral from the footpath off Fleets Lane6.9 View to the village from the footpath off Fleets Lane6.10 Cottages on Fleets Lane
- 7. From Sturton
- 7.1 Entering Stow by Capps Island on B1241
- 7.2 Entering Stow from Sturton by Mere House
- 7.3 View towards Sturton by Mere House



1.1 View across the fields on leaving the village on Ingham Road



1.2 Approaching Stow from Ingham Road by Barley House



1.3 A 19th century ex farmstead



1.4 View south from Ingham Road with Cathedral in the distance



1.5 Green lane looking north from Ingham Road and between Copperfields (an19th Century ex farmstead) and flat tops



1.6 Green Lane towards flat tops



1.7 A view of the flat tops from Green Lane



1.8 Green Lane towards Ingham Road



1.9 Green Lane from Ingham Road



1.11 View from Green Lane



1.10 Green Lane off Ingham Road



1.12 Across the fields from Green Lane



1.13a Beginning of public footpath from Squires's bridge to Coates



1.14 View from Green Lane towards Stow



1.13b View from Green Lane across the fields



1.15 Wild flowers along Green Lane



1.16 Across the fields towards the Ridge



1.17 Approach to Stow on Ingham Road as you approach the village sign



1.18 Squire's Bridge looking over the Till



1.19 River Till looking northwards from Ingham Road



1.20 River Till looking south



1.22 Cattle grazing by the Till



1.21 River Till from Ingham Road



1.23 Public footpath from Squire's Bridge to Coates



1.24 Towards the village from the River Till



2.1 Bungalows at Coates



1.25 Across the fields with the Cathedral in the distance



2.2 Coates Hall



2.3 Coates Hall



2.5 Coates Hall



2.4 Coates Hall from St Edith's



2.6 St Edith's



2.7 St Edith's looking towards farm buildings



2.9 St Edith's as you approach



2.8 St Edith's with medieval moat to foreground



2.10 The moat is part of the scheduled monument



2.11 Graveyard St Edith's



2.13 Groom's Cottages, Coates



2.12 The Maltby Family Monument



2.14 Farm Cottages at Coates



2.15 Coates medieval village site and Grange Farm



2.17 Coates Hall in the background



2.16 Coates medieval village site



2.18 Across to Coates from Ingham Road



2.19 Lane into Coates



2.21 View from by St Edith's to Grange Farm



2.20 Across the fields from Coates



3.1 Lane at Coates







3.10 Lane from Coates to Normanby near the Till



3.11 The Lane between Normanby and Coates looking in the direction of Coates



3.12 Burnt out barn on lane near Normanby



3.13 The flat tops, Normanby



3.14 Flat tops at Normanby from the north



3.16 East and West Farms from the flat-tops



3.15 East Farm from near the flat tops



13.17 West Farm, Normanby



3.18 18th Century Granary with lean-to 'cart' shed, West Farm



3.19 Farm buildings including 'meal house' (grinding corn for the cattle) to west of West Farm



3.20 Lane and Farm buildings (higher roofed building was the dairy) to side of West Farm



3.21 West Farm, cottages and East Farm



3.22 Rear of cottages Normanby and area of deserted medieval village



3.23 Entering Normanby from the north



3.24 Entering Normanby from Willingham on B1241



3.25 Entering Normanby (East Farm on the left) from the north on B1241



3.26 Leaving Normanby heading north on B1241



3.28 Looking to Stow Minster from Normanby



3.27 View to Trent valley from Normanby



3.29 View from Normanby looking down to Stow Minster



3.30 Looking towards Normanby from Coates/Normanby lane



3.31 Flat tops coming along lane from Coates



3.32 North from Coates/Normanby lane



3.33 Stow Minster from the Coates/Normanby Lane



3.34 Stow Village from the north on the B1241



4.2 Area by ponds on west side of Church Road



4.1 Ponds west of Church Road



4.3 Pond west of Church Street



5.1 Entrance to the cemetery



5.3 View from Cemetery towards Stow Minster



5.2 Stow Cemetery



5.4 Stow Park Road near Manor Farm



5.5 Towards the Trent from Manor Farm



5.7 Leaving Stow by the cemetery



5.6 Entering Stow from west



5.8 View to Stow Minster from the bridleway off Stow Park Road



5.9 Looking south along bridleway towards Stow Park Road



5.10 Looking west from bridleway along farm track



5.11 Looking west to the power station from the bridleway off Stow Park Road



5.12 View from Stow Park Road across the fields



5.13 North from Stow Park Road



5.15 Vistas to the south of Stow Park Road



5.14 North from Stow Park Road (solar farm in background)



5.16 Highfield Farm from the west



5.17 The electricity sub-station on Stow Park Road



6.1 Fleets Lane



5.18 Gallows Dale farmhouse



6.2 Fleets Lane 2





6.7 Bench at corner of Fleets Lane and Thorpe Lane



6.9 View to village from footpath off Fleets Lane



6.8 The Cathedral from footpath off Fleets Lane



6.10 Cottages on Fleets Lane



7.1 Entering Stow by Capps Island on B1241



7.2 Entering Stow from Sturton by Mere House



7.3 View towards Sturton by Mere House

Character Area 5 (Rural Sturton by Stow and Stow Park)

Supplementary Photographs of Character Area 5



Attractive tree lined west entrance to Sturton by Stow



Characteristic narrow lane with wide verges and hedges



CF3 Seat on Thorpe Lane



Cowdale lane to west of Bransby with wide verges and hedges and standards



IV1 Home Farm Bransby



IV5 View west towards Trent Industrial landscape



IV3 View towards Lincoln Edge and cathedral



L2 Subscription Mill



L7 West Lawn medieval deer park boundary



Listed building Old Barn Bransby



Oak in L7 West Lawn

