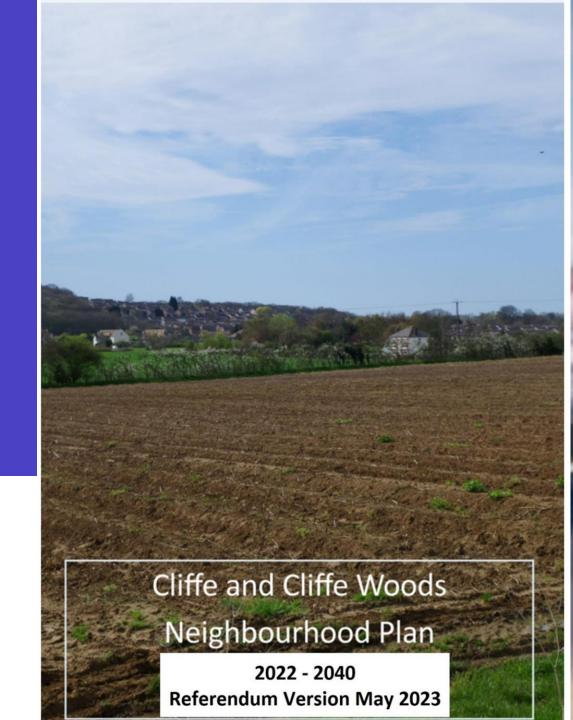
## Agenda

- What is a Neighbourhood Plan
- Process to Follow
- The Vision and Policies
- Referendum of Local Residents
- Future Medway Council Development Control (Planning)

# What is a Neighbourhood Plan

(and what it is not)



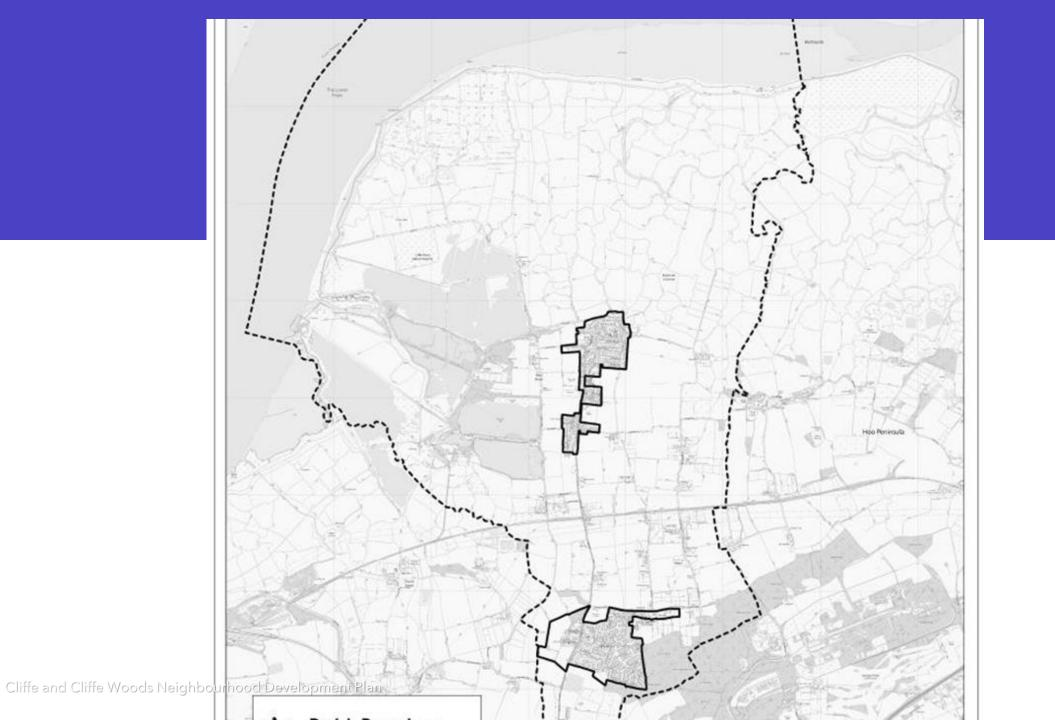
## What it is

- Neighbourhood planning gives communities direct power to develop a shared vision for their neighbourhood and shape the development and growth of their local area.
- They are able to choose where they want new homes, shops and offices to be built, have their say on what those new buildings should look like and what infrastructure should be provided, and grant planning permission for the new buildings they want to see go ahead.
- Neighbourhood planning provides a powerful set of tools for local people to plan for the types of development to meet their community's needs and where the ambition of the neighbourhood is aligned with the strategic needs and priorities of the wider local area.

#### What it is not

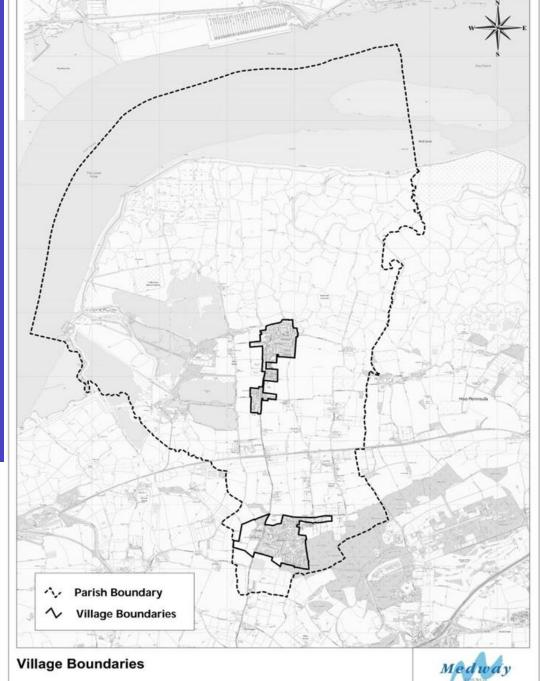
 Neighbourhood Planning does not prevent development, but can define how it is done, how it looks and the impact it has on the local community, and how it contributes to the local communitie's priorities.

It has to conform to the National Planning Policy Framework (it is a part of it)



## Process to Follow

Steering Group 2015 - 2023





#### Timeline

#### **NP** Area

Start of Process Area Agreed 2015

**Start of Process** 

Funding from Locality/support from C&CWPC

Committee
initially
established by
Nigel Moore after
he approached
the Parish Council

## Information Gathering 1

Parish Survey 07/2015

Village Infrastructure Survey 2015

Community Planning Workshop 06/2026

Visioning Workshop 02/17

Transport and employment Workshop 04/17

Heritage and Environment Workshop 04/27

## Information Gathering 2

Housing and Community Facilities Workshop 07/17

Housing Needs Survey (ACRK) 10/17

C&CW NHP Steering Group Workshop 02/19

Vision, objective and policies exhibitions both Cliffe & Cliffe Woods 07/19

## Regulation 14 & 16

Consultation on first draft NP Medway Council/Kent County Council - heritage and conservation 09/19 - 12/19

Regulation 14 (Draft Plan) Consultation COVID

Submitted to Medway Council 09/21! -Regulation 16

## Planning Inspector

Planning Inspector examination -

Impressed with quality of plan suggested updates (including date and update of stats) agreed and recommended for Referendum 01/2023

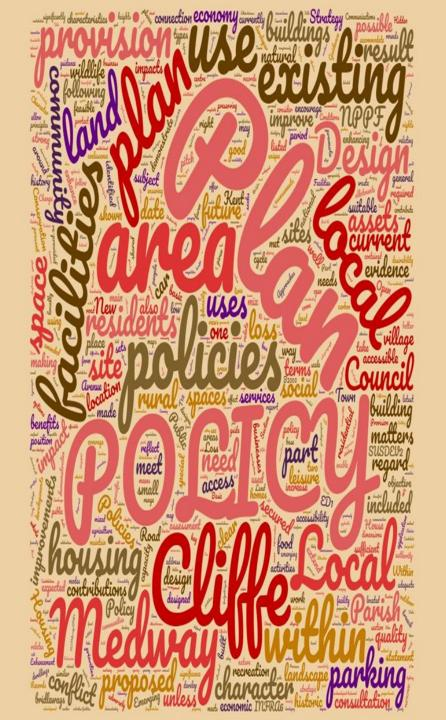
## **Key Statistics**

Table 1: Cliffe and Cliffe Woods Parish Key Statistics			
Population	Population	No. of Households	
	5,561	2,158	
Transport	No. of cars in Parish	No. of households without a car	
	2,159	129	
Employment	Persons economically active %	Persons Unemployed %	Persons working at home %
	62.0	2.2	28
Travel to work	Car as driver %	Train %	Bicycle or walking %
	60.3	2.28	2.6
Source 2021 census TS066, TS061			

## Challenges

- Current Medway Local Plan 2003 !!!
  - Uncertainty of updated Local Plan was initially due in 2020 (third attempt, still no clarity 2025 possible)
- National Planning Policy Framework High housing numbers identified for Medway led to **Developers ability to choose their sites across Medway** - including C&CW (if they could prove they were "sustainable")
  - Esquire two sites in Cliffe Woods (one complete)
  - Gladmans/Redrow (Cliffe Woods) being developed plus new additional proposal
  - 50 Retirement Homes (View Road, Cliffe Woods)
  - TRENPORT Cliffe (initial plans for 500, submitted outline plans for 250 Appealed against refusal)

## The Vision and Policies



#### The Vision

 "By 2040 the unique rural landscape of Cliffe and Cliffe Woods Parish will continue to be a haven for wildlife and agriculture, and provide homes, jobs and community infrastructure for people by protecting the heritage of the area and enhancing its character through sustainable development."

## **Policy Themes**

- Sustainable Development
- Economy and Employment
- Environment and Heritage
- Housing
- Infrastructure
- Community Facilities and Well Being

- POLICY SUSDEV 1: Settlement coalescence
- POLICY SUSDEV2: Loss of local facilities
- POLICY SUSDEV3: Changes of use
- POLICY SUSDEV4: Character
- POLICY SUSDEV5: Infrastructure Sufficiency Statements

- POLICY H1: Housing on Greenfield Sites
- POLICY H2: Housing Infill
- POLICY H3: Rural Exception sites
- POLICY H4: Conversion of Agricultural Buildings to Residential Use
- POLICY H5: House Extensions outside village boundaries
- POLICY H6: House Design

- POLICY H7: Housing Type and Tenure
- POLICY H8: Housing Density (30 per Acre)
- POLICY CF1: Loss of leisure and recreation facilities
- POLICY CF2: New and Improved provision
- POLICY CF3: Loss of community halls, centres, and places of worship
- POLICY CF4: Allotments
- POLICY CF5: Community Health
- POLICY E&H1: Public Open Spaces

15

- POLICY E&H2: Biodiversity
- POLICY E&H3: Hidden History
- POLICY E&H4: Design Guidelines
- POLICY ECON&EMP1: Agriculture
- POLICY ECON&EMP2: Recreation and Tourism
- POLICY ECON&EMP3: Change of use
- POLICY ECON&EMP4: Retail

- POLICY ECON&EMP5: New employment space
- POLICY INFRA1: Health Facilities
- POLICY INFRA2: Communications
- POLICY INFRA3: Transport walking and bridleways
- POLICY INFRA4: Parking Cars and Cycles
- POLICY INFRA5: Public Transport

- POLICY INFRA6: Public Transport Cycling in the Neighbourhood Area
- POLICY INFRA7: Road Safety
- POLICY INFRA 8: Provision of outdoor sports pitches
- POLICY INFRA 9: Infrastructure priorities

## Referendum of Local Residents

4<sup>th</sup> May 2023 - Alongside elections for the Strood Rural Ward on the Medway Council (Unitary)

The Neighbourhood Plan is voted on by the local residents

Options are:

YES to support it Or NO to reject it

If a majority of residents support it - it is passed to Medway Council (Planning) to adopt and use on any future planning applications in our area

# Future Medway Council Development Control (Planning)

For our Parish Area, if supported by local residents

## Summary

#### A Local Plan for our Local Area

## To be considered for ALL planning applications in our area.

(Trenport Planning Appeal 16<sup>th</sup> May 2023!)

#### **Special Thanks to**

The NHP Steering Group Past and Present (Local Residents and Parish Councillors) and professional advice and help from:

Lorraine Hart - Community Land Use

Jim Boot - Freelance Community Planner

<u>Email:</u> <u>chris.fribbins@cliffeandcliffewoods-pc.gov.uk</u>

Website: www.cliffeandcliffewoods-pc.gov.uk

## Thank you